

Planning Committee

To be held remotely on 21st April 2021 at 4:30pm

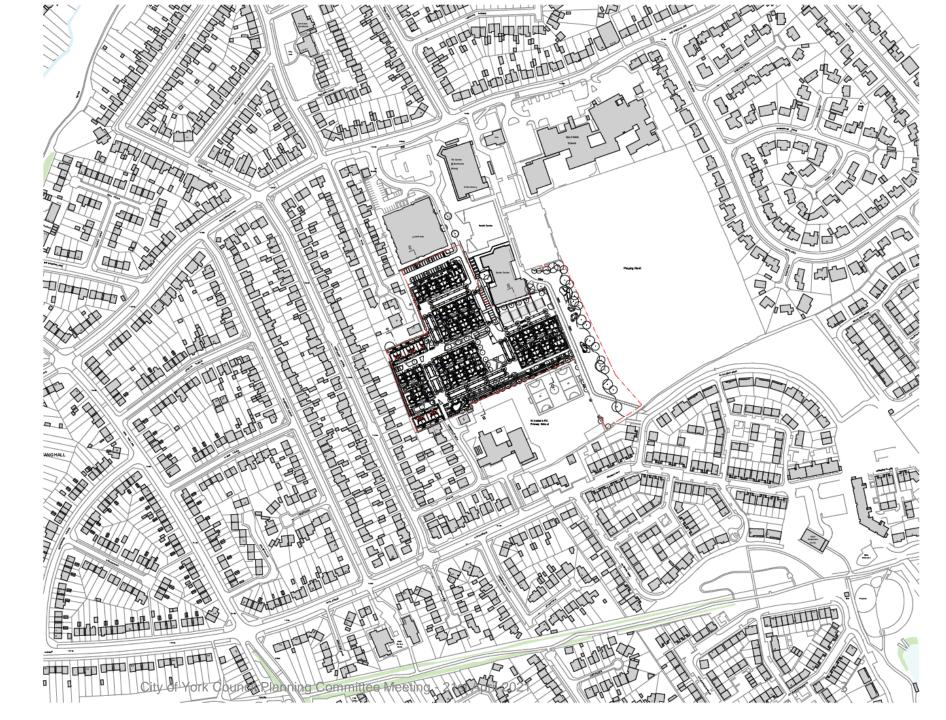
20/01916/OUTM - Burnholme Community Hub, Mossdale Avenue, York

Erection of 83no. dwellings (use class C3) with associated parking, landscaping, access and ancillary works. No matters reserved except for the appearance, scale and internal layout of 5no. self-build plots in Terrace 5.




Site Location Plan





Existing Site





View from North
East – sports
centre building and
proposed main
entrance





View from North: Main Access and Care Home Building





City of York Council Planning Committee Meeting - 21st April 2021

Access to front of community hub from Car park to East. Care Home buildings





Land to front of Community Hub





New access leading off Bad Bargain Lane





Proposed Pedestrian access from Darnbrook Walk





Proposed Site Plan

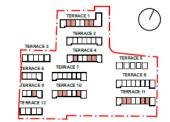




Housetype A – 2 Storey








KEY

Revision	Issued	Issue Title
	11/09/2 020	PLANNING
P1	21/12/2020	PLANNING - Revision



All measurements given are indicative, on site dimensions must be determined prior to the purchaser manufacture of any components. All discrepancies between indicative dimensions given and those measured on site to be brought to architect's



15 - 29 Winds or Street London N1 80G +44 (0)20 7608 1505 mikhailriches.com

DRAWINGTITLE

B | Burnholme, He

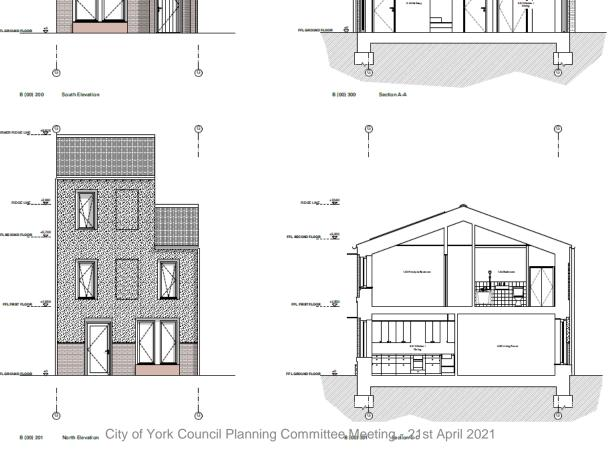
House Type A - 2B/4P Elevations and Sections

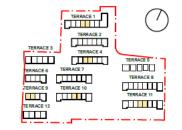
PROJECT Burnholn		orth	
CLIENT: HDP - Cit	y of Yorl	t Council	DATE: 21/12/2020
DRAWIN PLANNIN		US:	SCALE: 1:100 @ A
Project:	Site No.	Drawing No.	Revision
288	В	A (db2002	D1

Housetype B – 3 Storey









Revision	Issued	IssueTitle
	11/09/2020	PLANNING
P1	21/12/2020	PLANNING - Revision



NOT FOR CONSTRUCTION DO NOT SCALE FROMTHIS DRAWING

All measurements given are indicative, on site dimensions must be determined prior to the purchaser manufacture of any components. All discrepancies between indicative dimensions given and those measured on site to be brought to architect's



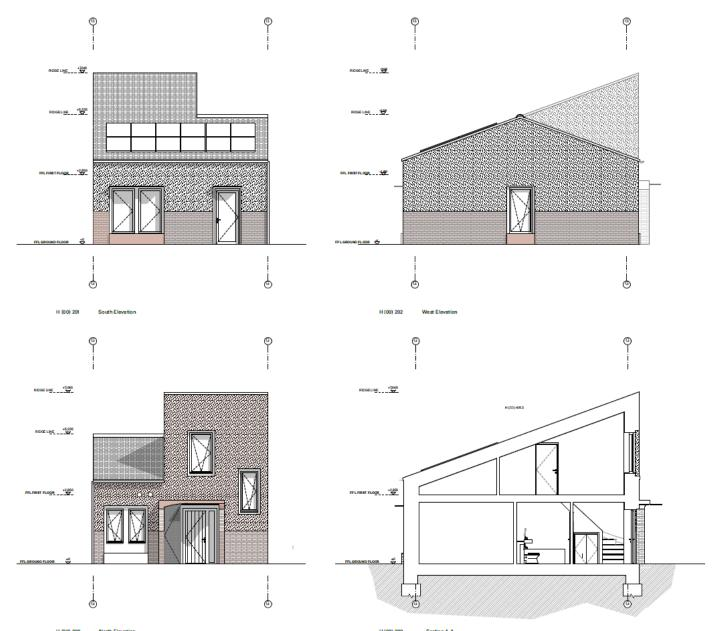
15 - 29 Winds or Street London N1 80G +44 (0)20 7608 1505 mikhailriches.com

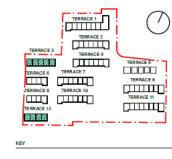
DRAWINGTITLE:

House Type B - 3B/5P **Elevations and Sections**

PROJECT: Burnholm		orth	
CLIENT: HDP - City	y of York	c Council	DATE: 21/12/2020
DRAWING STATUS: PLANNING 1		JS:	SCALE: 1:100 @ A
Project	Site No.	Drawing - O No.	Revision
288	В	B (00) 002	D1

Housetype H – 1.5 Storey









NOT FOR CONSTRUCTION DO NOT SCALE FROMTHIS DRAWING

All measurements given are indicative, on site dimensions must be determined to the purchaser manufacture of any components. All discrepancies between indicative dimensions given and those measured on site to be brought to archite attention.



15 - 29 Winds or Street London N1 80G +44 (0)20 7608 1505 mikhailriches.com

DRAWINGTITLE:

B | Burnholme, He worth

House Type H - 2B/4P Elevations and Sections

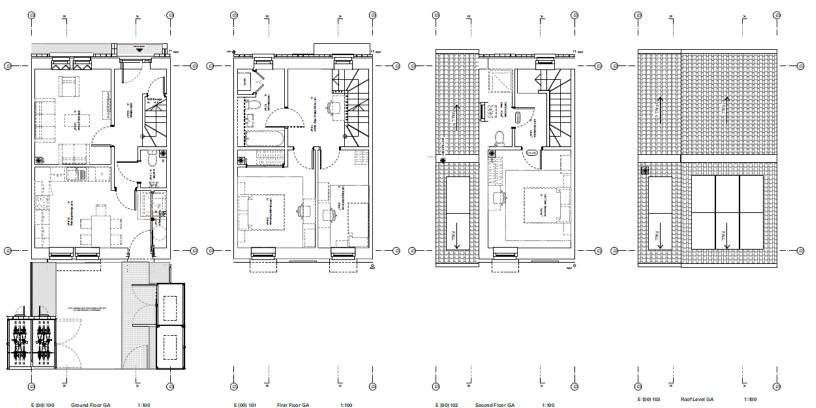
PROJECT:	
Burnholme, Heworth	
CLIENT:	DATE:
HDP - City of York Council	21/12/2020
DRAWING STATUS:	SCALE:
PLANNING	1:100 @ A3
Project: Site Drawing.	Revision
288 B H (00)	002



City of York Council Planning Committee Weeting - 21st April 2021

Housetype E – Floor Plans









NOT FOR CONSTRUCTION DO NOT SCALE FROMTHIS DRAWING

to the purchaser manufacture of any components. All discrepancies between indicative dimensions given and those measured on site to be brought to architect's attention.

MIKHAIL RICHES

+44 (0)20 7608 1505 mikhailriches.com

DRAWINGTITL

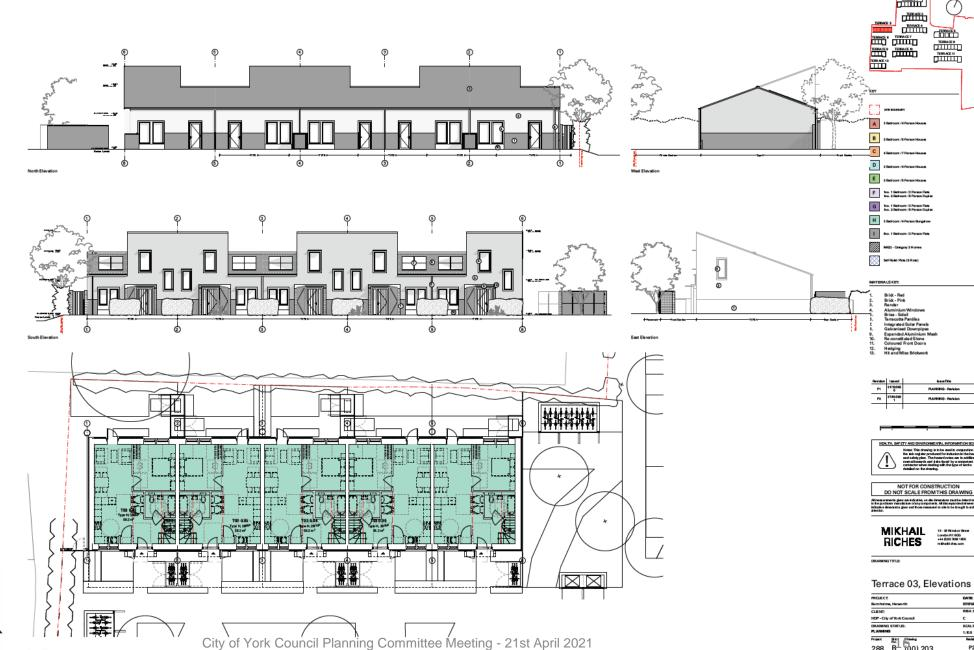
B | Burnholme, H

House Type E - 3B/5P Plans

PROJECT			
Burnholn	ne, Hew	orth	
CLIENT:			DATE:
HDP - City of York Council		21/12/2020	
DRAWING STATUS:		SCALE:	
PLANNIN	G		1:100 @ A3
Project:	Site No.	Drawing No.	Revision
288	В	E (0 <u>0</u>)5001	P1



Terrace 03 Plan and Elevations





Terrace 06 – Plan and Elevations





City of York Council Planning Committee Meeting - 21st April 2021



NOT FOR CONSTRUCTION DO NOT SCALE FROM THIS DRAWING

MIKHAIL 15-39 Windoor Street
London R1 1009
144 (\$350 NIGE 1006
184 (\$350 NIGE 1006
18

Terrace 06, Elevations

PROJECT	DATE: 27/01/2021 REA Stage: C
Burnholme, He worth	
CLENT:	
HDF - City of York Council	
DRAWING STATUS:	SCALE
PLANNING	1:100 @ A1
Project Site Drawing	Revisi on
200 8 (00) 206	P2



Terrace 07 Site Plan





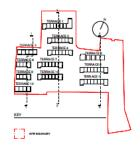
Terraces 5,8,11 Plan



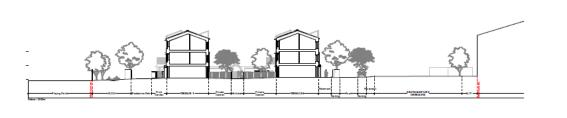


Site Wide Sections











Revision	leased	la sue Title
P1	27'000	PLANNING - Revision
P2	2781.002 1	PLANNING - Revision

NOT FOR CONSTRUCTION DO NOT SCALE FROM THIS DRAWIN

MIKHAIL 16-28 Windoor Street London NO 6025 +44 8030 NO 6025 +64 8030 NO 6025 NO 6025

Site Wide Sections

DIECT	DATE:
nholme, Heworth	27/01/2 021
ENT:	RIIA Stage:
P - City of York Council	c
AWING STATUS:	SCALE:
UNNING	1:250 @ A1
act Sigs Drawing	Reddon
88 B (00) 300	P2

